Tropical Cyclone Report Hurricane Marie (EP142008) 1-6 October 2008

Stacy R. Stewart National Hurricane Center 16 November 2008 (updated to correct tables)

Marie was a category 1 hurricane (on the Saffir-Simpson Hurricane Scale) that remained over water during its entire lifetime and did not threaten any land areas.

a. Synoptic History

Marie originated from a tropical wave that emerged from the west coast of Africa on 6 September 2008. The wave moved quickly westward with little or no associated convection until it reached Central America about two weeks later. On 24 September when the wave emerged over the eastern North Pacific, a few weak bands of convection finally developed. However, this system showed no signs of having a closed surface circulation until 28 September when the system was located about 300 n mi south of Manzanillo, Mexico. The low pressure system moved west-northwestward at about 10 kt for the next few days and gradually acquired enough convective organization to be classified as Tropical Depression Fourteen-E at 0600 UTC 1 October about 510 n mi southwest of the southern tip of Baja California, Mexico. The "best track" chart of the tropical cyclone's path is given in Fig. 1, with the wind and pressure histories shown in Figs. 2 and 3, respectively. The best track positions and intensities are listed in Table 1^1 .

After becoming a tropical cyclone, the system continued its west-northwestward motion for the next 24 h and quickly strengthened into Tropical Storm Marie at 1200 UTC that same day. The intensity leveled off at an estimated 45 kt for the ensuing 24 h. A second significant intensification phase of 25 kt in 24 h occurred between 0000 UTC 3 October and 0000 UTC 4 October, during which time Marie reached hurricane status by 1800 UTC 3 October about 755 n mi west-southwest of the southern tip of Baja California (Fig. 4).

Marie's status as a hurricane was relatively short-lived even though the upper-level vertical wind shear conditions were quite favorable for strengthening to occur. By 1200 UTC 4 October, a steady weakening trend was initiated as Marie turned westward and began moving slowly over lower sea-surface temperatures, below 26° C, and also into a more stable atmospheric environment. Marie weakened to a tropical storm late on 4 October, became a depression at 1200 UTC 6 October, and degenerated into a non-convective low pressure system 12 h later when the cyclone was located about 860 n mi west-southwest of Baja California.

¹ A digital record of the complete best track, including wind radii, can be found on line at <u>ftp://ftp.nhc.noaa.gov/atcf</u>. Data for the current year's storms are located in the *btk* directory, while previous years' data are located in the *archive* directory.

After losing its deep vertical structure, the remnant low lingered in the same general area for about 24 h before turning to the southwest on 7 October. Over the course of the next 12 days, Marie's tenacious remnant circulation sped up and slowed down, and made a couple of small, tight loops while moving in a direction between southwest and west-southwest. Other than a few brief periods with deep convection, the remnant low remained devoid of any convective organization due to unfavorable upper-level shear conditions. On 19 October, the system was finally absorbed into the eastern North Pacific Intertropical Convergence Zone (ITCZ) about 1050 n mi east-southeast of the Hawaiian Islands.

b. Meteorological Statistics

Observations in Hurricane Marie (Figs. 2 and 3) include satellite-based Dvorak technique intensity estimates from the Tropical Analysis and Forecast Branch (TAFB) and the Satellite Analysis Branch (SAB). Data and imagery from NOAA polar-orbiting satellites, the NASA Tropical Rainfall Measuring Mission (TRMM), the NASA QuikSCAT, and Defense Meteorological Satellite Program (DMSP) satellites, among others, were also useful in tracking Marie.

There was only one ship that reported tropical storm force winds associated with Marie. At 0600 UTC 5 October, the ship **Jo Spruce** (call sign PFAS) located about 70 n mi due north of the center of Marie reported a sustained easterly wind of 35 kt and a pressure of 1009.0 mb.

c. Casualty and Damage Statistics

There were no reports of damage or casualties associated with Hurricane Marie.

d. Forecast and Warning Critique

The possible genesis of Marie was first mentioned in the Tropical Weather Outlook (TWO) beginning at 1800 UTC 29 September. The possibility of tropical cyclone formation was included in the TWO issued at 0000 UTC 1 October, only 6 h prior to genesis. Likewise, the experimental genesis forecast probability did not reach the high category (> 50%) until just 6 h prior to formation.

A verification of official and guidance model track forecasts is given in Table 2. Average official track errors for Marie were 29, 46, 74, 106, 169, 215, and 182 n mi for the 12, 24, 36, 48, 72, 96, and 120 h forecasts, respectively. The number of forecasts ranged from 21 at 12 h to only 3 at 120 h. These errors are lower than the average long-term official track errors from 12 h to 36 h, greater than average at 48, 72, and 96 h, and lower than average at 120 h (Table 2). The NHC official track forecasts (OFCL) generally outperformed all available model guidance except for the GFDI, AEMI, and EMXI models, and the model consensus, TVCN. The EMXI model performed exceptionally well with Marie and had track errors that were about 50 percent those of OFCL.

Average official intensity errors were 5, 10, 12, 12, 10, 6, and 7 kt for the 12, 24, 36, 48, 72, 96, and 120 h forecasts, respectively. For comparison, the average long-term official intensity errors are 6, 10, 14, 16, 19, 19, and 19 kt, respectively (Table 3). Although the official intensity forecasts were better than average at all forecast times, the same top-performing track models – GFDI, AEMI, EMXI, and TVCN – also outperformed the OFCL intensity forecasts.

No tropical cyclone watches or warnings were associated with Marie.

Date/Time (UTC)	Latitude (°N)	Longitude (°W)	Pressure Wind (mb) Speed (kt)		Stage	
01 / 0600	16.3	115.4 1006 30		tropical depression		
01 / 1200	17.0	116.1	1000	45	tropical storm	
01 / 1800	17.6	117.5	1000	45	"	
02 / 0000	17.8	118.6	1000	45	"	
02 / 0600	17.9	119.3	1000	45	11	
02 / 1200	17.9	119.9	1000	45	11	
02 / 1800	17.8	120.6	1000	45	11	
03 / 0000	17.7	121.1	1000	45	"	
03 / 0600	17.6	121.6	997	50	"	
03 / 1200	17.6	121.9	990	60	"	
03 / 1800	17.6	122.1	987	65	hurricane	
04 / 0000	17.7	122.2	984	70	"	
04 / 0600	17.9	122.2	984	70	"	
04 / 1200	18.1	122.1	987	65	"	
04 / 1800	18.3	122.1	992	55	tropical storm	
05 / 0000	18.5	122.1	1000	45	"	
05 / 0600	18.8	121.9	1001	40	"	
05 / 1200	18.8	122.2	1001	40	"	
05 / 1800	18.7	122.5	1004	35	"	
06 / 0000	18.7	122.8	1004	35	"	
06 / 0600	18.7	123.1	1004	35	"	
06 / 1200	18.7	123.3	1006	30	tropical depression	
06 / 1800	18.9	123.6	1007	25	"	
07 / 0000	18.8	124.1	1007	25	remnant low	
07 / 0600	18.4	124.5	1007	25	"	
07 / 1200	18.1	125.0	1008	25	"	
07 / 1800	17.7	125.5	1008	25	"	
08 / 0000	17.5	125.8	1009	25	"	
08 / 0600	17.3	126.3	1009	25	"	
08 / 1200	17.1	126.7	1009	25	"	
08 / 1800	16.9	127.1	1009	25	"	
09 / 0000	16.6	127.3	1009	25	"	
09 / 0600	16.3	127.5	1009	25	"	
09 / 1200	16.0	127.5	1009	25	"	
09 / 1800	15.6	127.3	1009	25	"	
10 / 0000	15.2	127.0	1009	25	"	
10 / 0600	14.7	126.5	1009	25	"	
10 / 1200	14.2	125.9	1009	25	"	
10 / 1800	13.7	125.4	1009	25	"	
11 / 0000	13.1	124.9	1009	25	"	

Table 1.Best track for Hurricane Marie, 1-6 October 2008.

11/0600 12.5 124.3 1009 25 " $11/1200$ 12.2 124.0 1009 25 " $11/1200$ 12.0 123.5 1010 20 " $12/0000$ 12.0 123.0 1010 20 " $12/1200$ 11.7 122.5 1010 20 " $12/1800$ 11.6 122.7 1010 20 " $13/0000$ 11.7 123.0 1010 20 " $13/0000$ 11.8 123.2 1011 15 " $13/1800$ 11.8 123.7 1011 15 " $14/1000$ 11.5 124.0 1010 20 " $14/1800$ 11.5 124.2 1010 20 " $15/0000$ 11.5 124.4 1010 20 " $15/0000$ 11.0 126.6 1009 2						
$\begin{array}{c ccccccccccccccccccccccccccccccccccc$	11 / 0600	12.5	124.3	1009	25	"
11/1800 12.0 123.0 1010 20 12/0000 12.0 123.0 1010 20 " 12/000 11.7 122.5 1010 20 " 12/1200 11.5 122.5 1010 20 " 12/1800 11.6 122.7 1010 20 " 13/0000 11.7 123.0 1010 20 " 13/0600 11.8 123.2 1011 15 " 13/1200 11.8 123.7 1011 15 " 13/1800 11.8 123.7 1010 20 " 14/0000 11.7 124.0 1010 20 " 14/1800 11.5 124.2 1010 20 " 14/1800 11.5 124.8 1010 20 " 15/1800 11.0 126.0 1010 20 " 16/0000 11.0 126.6 1009 2	11 / 1200	12.2	124.0	1009	25	"
12/0000 12.0 12.0 1010 20 12/000 11.7 122.5 1010 20 " 12/1200 11.5 122.5 1010 20 " 12/1800 11.6 122.7 1010 20 " 13/000 11.7 123.0 1010 20 " 13/000 11.8 123.2 1011 15 " 13/1200 11.8 123.7 1011 15 " 13/1800 11.5 124.0 1010 20 " 14/0000 11.5 124.2 1010 20 " 14/1800 11.5 124.5 1010 20 " 15/0000 11.3 125.0 1010 20 " 15/1200 11.1 125.4 1010 20 " 15/1800 11.0 126.6 1009 25 " 16/1000 10.9 127.2 1009 25 </td <td>11 / 1800</td> <td>12.0</td> <td>123.5</td> <td>1010</td> <td>20</td> <td>"</td>	11 / 1800	12.0	123.5	1010	20	"
12/1000 11.7 122.3 1010 20 12/1200 11.5 122.5 1010 20 " 12/1800 11.6 122.7 1010 20 " 13/1000 11.7 123.0 1010 20 " 13/100 11.8 123.2 1011 15 " 13/100 11.8 123.7 1011 15 " 13/1800 11.8 123.7 1011 15 " 14/1000 11.5 124.0 1010 20 " 14/1200 11.5 124.2 1010 20 " 15/0000 11.5 124.4 1010 20 " 15/0000 11.3 125.0 1010 20 " 15/1200 11.1 126.6 1009 25 " 16/0000 10.9 127.2 1009 25 " 16/1200 10.9 127.8 1009 25	12 / 0000	12.0	123.0	1010	20	"
12/1200 11.5 122.3 1010 20 12/1800 11.6 122.7 1010 20 " 13/0000 11.7 123.0 1010 20 " 13/0000 11.8 123.2 1011 15 " 13/1200 11.8 123.4 1011 15 " 13/1800 11.8 123.7 1011 15 " 14/0000 11.7 124.0 1010 20 " 14/1200 11.5 124.2 1010 20 " 14/1800 11.5 124.2 1010 20 " 14/1800 11.5 124.2 1010 20 " 15/0000 11.3 125.0 1010 20 " 15/1200 11.1 125.4 1010 20 " 16/0000 11.0 126.6 1009 25 " 16/1200 10.9 127.2 1009	12 / 0600	11.7	122.5	1010	20	"
12/1800 11.7 122.7 1010 20 13/0000 11.7 123.0 1010 20 " 13/0600 11.8 123.2 1011 15 " 13/1200 11.8 123.7 1011 15 " 13/1800 11.8 123.7 1011 15 " 14/0000 11.7 124.0 1010 20 " 14/0600 11.5 124.2 1010 20 " 14/1800 11.5 124.2 1010 20 " 14/1800 11.5 124.2 1010 20 " 15/0000 11.5 124.8 1010 20 " 15/1200 11.1 125.4 1010 20 " 15/1800 11.0 126.6 1009 25 " 16/0000 10.9 127.2 1009 25 " 16/1200 10.9 128.4 1009	12 / 1200	11.5	122.5	1010	20	"
13/0000 11.7 123.0 1010 20 13/0600 11.8 123.2 1011 15 " 13/1200 11.8 123.4 1011 15 " 13/1800 11.8 123.7 1011 15 " 14/0000 11.5 124.0 1010 20 " 14/1200 11.5 124.2 1010 20 " 14/1800 11.5 124.2 1010 20 " 14/1800 11.5 124.2 1010 20 " 15/0000 11.5 124.8 1010 20 " 15/0000 11.3 125.0 1010 20 " 15/1200 11.1 126.6 1009 25 " 16/0000 10.9 127.2 1009 25 " 16/1800 10.9 128.4 1009 25 " 17/0000 11.0 130.0 1009	12 / 1800	11.6	122.7	1010	20	"
13/0000 11.8 123.2 1011 13 13/1200 11.8 123.4 1011 15 " 13/1800 11.8 123.7 1011 15 " 14/0000 11.7 124.0 1010 20 " 14/1200 11.5 124.2 1010 20 " 14/1200 11.5 124.2 1010 20 " 14/1800 11.5 124.2 1010 20 " 15/0000 11.5 124.8 1010 20 " 15/0000 11.3 125.0 1010 20 " 15/1200 11.1 125.4 1010 20 " 16/0000 11.0 126.6 1009 25 " 16/1200 10.9 127.8 1009 25 " 17/0000 11.0 130.0 1009 25 " 17/0000 11.0 130.0 1009	13 / 0000	11.7	123.0	1010	20	"
13 / 1200 11.8 123.4 1011 13 13 / 1800 11.8 123.7 1011 15 " 14 / 0000 11.7 124.0 1010 20 " 14 / 0600 11.5 124.0 1010 20 " 14 / 1200 11.5 124.2 1010 20 " 14 / 1800 11.5 124.2 1010 20 " 15 / 0000 11.5 124.8 1010 20 " 15 / 0000 11.3 125.0 1010 20 " 15 / 1200 11.1 125.4 1010 20 " 15 / 1200 11.1 126.6 1009 25 " 16 / 0000 11.0 126.6 1009 25 " 16 / 1200 10.9 127.2 1009 25 " 17 / 0600 11.0 130.0 1009 25 " 17 / 1200 11.2 130.9 1009 25 " 17 / 1800 11.2 131.9 1009 </td <td>13 / 0600</td> <td>11.8</td> <td>123.2</td> <td>1011</td> <td>15</td> <td>"</td>	13 / 0600	11.8	123.2	1011	15	"
13/1800 11.8 125.7 1011 13 14/0000 11.7 124.0 1010 20 " 14/0600 11.5 124.0 1010 20 " 14/1200 11.5 124.2 1010 20 " 14/1800 11.5 124.2 1010 20 " 14/1800 11.5 124.2 1010 20 " 15/0000 11.5 124.8 1010 20 " 15/0600 11.3 125.0 1010 20 " 15/1800 11.0 126.6 1009 25 " 16/0600 10.9 127.2 1009 25 " 16/1200 10.9 127.8 1009 25 " 17/0600 11.0 130.0 1009 25 " 17/1200 11.2 130.9 1009 25 " 17/1800 11.2 131.9 1009	13 / 1200	11.8	123.4	1011	15	"
14/0000 11.7 124.0 1010 20 14/0600 11.5 124.0 1010 20 " 14/1200 11.5 124.2 1010 20 " 14/1800 11.5 124.2 1010 20 " 15/0000 11.5 124.8 1010 20 " 15/0000 11.3 125.0 1010 20 " 15/1200 11.1 125.4 1010 20 " 15/1800 11.0 126.6 1009 25 " 16/0600 10.9 127.2 1009 25 " 16/1200 10.9 127.8 1009 25 " 17/0000 10.9 129.2 1009 25 " 17/1200 11.2 130.9 1009 25 " 17/1800 11.2 131.9 1009 25 " 18/0600 10.9 133.9 1009	13 / 1800	11.8	123.7	1011	15	"
14/0000 11.5 124.0 1010 20 " 14/1200 11.5 124.2 1010 20 " 14/1800 11.5 124.5 1010 20 " 15/0000 11.5 124.8 1010 20 " 15/0000 11.3 125.0 1010 20 " 15/1200 11.1 125.4 1010 20 " 15/1200 11.1 125.4 1010 20 " 15/1800 11.0 126.6 1009 25 " 16/0000 10.9 127.2 1009 25 " 16/1200 10.9 127.8 1009 25 " 17/0000 10.9 129.2 1009 25 " 17/0600 11.0 130.0 1009 25 " 17/1200 11.2 131.9 1009 25 " 18/0000 11.0 132.9 1009 25 " 18/1200 10.8 134.9 1009 <td< td=""><td>14 / 0000</td><td>11.7</td><td>124.0</td><td>1010</td><td>20</td><td>"</td></td<>	14 / 0000	11.7	124.0	1010	20	"
14/1200 11.3 124.2 1010 20 14/1800 11.5 124.5 1010 20 " 15/0000 11.5 124.8 1010 20 " 15/0600 11.3 125.0 1010 20 " 15/1200 11.1 125.4 1010 20 " 15/1800 11.0 126.6 1009 25 " 16/0000 11.0 126.6 1009 25 " 16/0600 10.9 127.2 1009 25 " 16/1200 10.9 127.8 1009 25 " 16/1800 10.9 128.4 1009 25 " 17/0600 11.0 130.0 1009 25 " 17/1200 11.2 130.9 1009 25 " 18/0000 11.0 132.9 1009 25 " 18/0600 10.9 133.9 1009 25 " 18/1200 10.8 134.9 1009 25 <t< td=""><td>14 / 0600</td><td>11.5</td><td>124.0</td><td>1010</td><td>20</td><td>"</td></t<>	14 / 0600	11.5	124.0	1010	20	"
15/0000 11.5 124.8 1010 20 " $15/0600$ 11.3 125.0 1010 20 " $15/1200$ 11.1 125.4 1010 20 " $15/1800$ 11.0 126.0 1010 20 " $16/0000$ 11.0 126.6 1009 25 " $16/0000$ 10.9 127.2 1009 25 " $16/1200$ 10.9 127.8 1009 25 " $16/1800$ 10.9 127.8 1009 25 " $16/1800$ 10.9 128.4 1009 25 " $17/0000$ 10.9 129.2 1009 25 " $17/0000$ 11.0 130.0 1009 25 " $17/1200$ 11.2 130.9 1009 25 " $18/0000$ 11.0 132.9 1009 25 " $18/0000$ 10.9 133.9 1009 25 " $18/1800$ 10.7 136.0 1009 25 " $19/0000$ 10.6 137.0 1009 25 " $19/0000$ 10.6 138.0 1010 20 " $19/1200$ 10.6 139.0 1010 20 " $19/1800$ 10.6 139.0 1010 20 "	14 / 1200	11.5	124.2	1010	20	"
1370000 11.3 124.8 1010 20 15/0600 11.3 125.0 1010 20 " 15/1200 11.1 125.4 1010 20 " 15/1200 11.1 125.4 1010 20 " 15/1800 11.0 126.0 1010 20 " 16/0000 11.0 126.6 1009 25 " 16/000 10.9 127.2 1009 25 " 16/1800 10.9 128.4 1009 25 " 17/0000 10.9 129.2 1009 25 " 17/1200 11.2 130.9 1009 25 " 17/1800 11.2 131.9 1009 25 " 18/0000 11.0 132.9 1009 25 " 18/1200 10.8 134.9 1009 25 " 18/1800 10.7 136.0 1009 2	14 / 1800	11.5	124.5	1010	20	"
137/0000 11.3 123.0 1010 20 15/1200 11.1 125.4 1010 20 " 15/1800 11.0 126.0 1010 20 " 16/0000 11.0 126.6 1009 25 " 16/0000 10.9 127.2 1009 25 " 16/1200 10.9 127.2 1009 25 " 16/1800 10.9 127.8 1009 25 " 16/1800 10.9 128.4 1009 25 " 17/0000 10.9 129.2 1009 25 " 17/1200 11.2 130.9 1009 25 " 17/1800 11.2 131.9 1009 25 " 18/0000 11.0 132.9 1009 25 " 18/0600 10.9 133.9 1009 25 " 18/1800 10.7 136.0 1009 <td< td=""><td>15 / 0000</td><td>11.5</td><td>124.8</td><td>1010</td><td>20</td><td>"</td></td<>	15 / 0000	11.5	124.8	1010	20	"
13 / 1200 11.1 123.4 1010 20 15 / 1800 11.0 126.0 1010 20 " 16 / 0000 11.0 126.6 1009 25 " 16 / 0600 10.9 127.2 1009 25 " 16 / 1200 10.9 127.8 1009 25 " 16 / 1800 10.9 128.4 1009 25 " 17 / 0000 10.9 129.2 1009 25 " 17 / 0600 11.0 130.0 1009 25 " 17 / 1200 11.2 130.9 1009 25 " 17 / 1800 11.2 131.9 1009 25 " 18 / 0600 10.9 133.9 1009 25 " 18 / 1200 10.8 134.9 1009 25 " 18 / 1800 10.7 136.0 1009 25 " 19 / 0600 10.6 137.0	15 / 0600	11.3	125.0	1010	20	"
13 / 1800 11.0 120.0 1010 20 16 / 0000 11.0 126.6 1009 25 " 16 / 0600 10.9 127.2 1009 25 " 16 / 1200 10.9 127.2 1009 25 " 16 / 1200 10.9 127.8 1009 25 " 16 / 1800 10.9 128.4 1009 25 " 17 / 0000 10.9 129.2 1009 25 " 17 / 0600 11.0 130.0 1009 25 " 17 / 1200 11.2 130.9 1009 25 " 17 / 1800 11.2 131.9 1009 25 " 18 / 0600 10.9 133.9 1009 25 " 18 / 1200 10.8 134.9 1009 25 " 18 / 1800 10.7 136.0 1009 25 " 19 / 0600 10.6 138.0	15 / 1200	11.1	125.4	1010	20	"
16 / 0000 11.0 120.0 1009 23 16 / 0600 10.9 127.2 1009 25 " 16 / 1200 10.9 127.8 1009 25 " 16 / 1800 10.9 127.8 1009 25 " 16 / 1800 10.9 128.4 1009 25 " 17 / 0000 10.9 129.2 1009 25 " 17 / 0600 11.0 130.0 1009 25 " 17 / 1200 11.2 130.9 1009 25 " 17 / 1800 11.2 131.9 1009 25 " 18 / 0600 10.9 133.9 1009 25 " 18 / 1200 10.8 134.9 1009 25 " 18 / 1800 10.7 136.0 1009 25 " 19 / 0600 10.6 137.0 1009 25 " 19 / 1200 10.6 139.0	15 / 1800	11.0	126.0	1010	20	"
10 / 0000 10.9 127.2 1009 23 16 / 1200 10.9 127.8 1009 25 " 16 / 1800 10.9 128.4 1009 25 " 17 / 0000 10.9 129.2 1009 25 " 17 / 0600 11.0 130.0 1009 25 " 17 / 1200 11.2 130.9 1009 25 " 17 / 1800 11.2 131.9 1009 25 " 18 / 0000 11.0 132.9 1009 25 " 18 / 0000 10.9 133.9 1009 25 " 18 / 1200 10.8 134.9 1009 25 " 18 / 1800 10.7 136.0 1009 25 " 19 / 0000 10.6 137.0 1009 25 " 19 / 0600 10.6 138.0 1010 20 " 19 / 1200 10.6 139.0	16 / 0000	11.0	126.6	1009	25	"
16/1200 10.9 127.8 1009 2.5 16/1800 10.9 128.4 1009 25 " 17/0600 10.9 129.2 1009 25 " 17/0600 11.0 130.0 1009 25 " 17/1200 11.2 130.9 1009 25 " 17/1800 11.2 131.9 1009 25 " 18/0000 11.0 132.9 1009 25 " 18/0000 10.9 133.9 1009 25 " 18/0600 10.9 133.9 1009 25 " 18/1200 10.8 134.9 1009 25 " 18/1800 10.7 136.0 1009 25 " 19/0000 10.6 137.0 1009 25 " 19/1200 10.6 138.0 1010 20 " 19/1800 absorbed into ITCZ	16 / 0600	10.9	127.2	1009	25	"
107 1800 10.9 128.4 1009 23 17 / 0000 10.9 129.2 1009 25 " 17 / 0600 11.0 130.0 1009 25 " 17 / 1200 11.2 130.9 1009 25 " 17 / 1200 11.2 130.9 1009 25 " 17 / 1800 11.2 131.9 1009 25 " 18 / 0000 11.0 132.9 1009 25 " 18 / 0600 10.9 133.9 1009 25 " 18 / 1200 10.8 134.9 1009 25 " 18 / 1200 10.6 137.0 1009 25 " 19 / 0000 10.6 137.0 1009 25 " 19 / 0600 10.6 138.0 1010 20 " 19 / 1200 10.6 139.0 1010 20 " 19 / 1800 absorbed into ITCZ	16 / 1200	10.9	127.8	1009	25	"
177/0000 10.9 129.2 1009 25 17/0600 11.0 130.0 1009 25 " 17/1200 11.2 130.9 1009 25 " 17/1800 11.2 131.9 1009 25 " 17/1800 11.2 131.9 1009 25 " 18/0000 11.0 132.9 1009 25 " 18/0600 10.9 133.9 1009 25 " 18/1200 10.8 134.9 1009 25 " 18/1800 10.7 136.0 1009 25 " 19/0000 10.6 137.0 1009 25 " 19/0600 10.6 138.0 1010 20 " 19/1200 10.6 139.0 1010 20 " 19/1800 absorbed into ITCZ	16 / 1800	10.9	128.4	1009	25	"
17 / 1200 11.2 130.9 1009 25 " 17 / 1800 11.2 131.9 1009 25 " 18 / 0000 11.0 132.9 1009 25 " 18 / 0600 10.9 133.9 1009 25 " 18 / 0600 10.9 133.9 1009 25 " 18 / 1200 10.8 134.9 1009 25 " 18 / 1800 10.7 136.0 1009 25 " 19 / 0000 10.6 137.0 1009 25 " 19 / 0600 10.6 138.0 1010 20 " 19 / 1200 10.6 139.0 1010 20 " 19 / 1800 absorbed into ITCZ	17 / 0000	10.9	129.2	1009	25	"
177/1200 11.2 130.9 1009 25 17/1800 11.2 131.9 1009 25 " 18/0000 11.0 132.9 1009 25 " 18/0000 10.9 133.9 1009 25 " 18/1200 10.8 134.9 1009 25 " 18/1800 10.7 136.0 1009 25 " 19/0000 10.6 137.0 1009 25 " 19/0000 10.6 138.0 1010 20 " 19/1200 10.6 139.0 1010 20 " 19/1800 absorbed into ITCZ	17 / 0600	11.0	130.0	1009	25	"
11/7 1800 11.2 131.9 1009 23 18/000 11.0 132.9 1009 25 " 18/0600 10.9 133.9 1009 25 " 18/0600 10.9 133.9 1009 25 " 18/1200 10.8 134.9 1009 25 " 18/1800 10.7 136.0 1009 25 " 19/0000 10.6 137.0 1009 25 " 19/0600 10.6 138.0 1010 20 " 19/1200 10.6 139.0 1010 20 " 19/1800	17 / 1200	11.2	130.9	1009	25	"
1870000 11.0 132.9 1009 23 1870000 10.9 133.9 1009 25 " 18/1200 10.8 134.9 1009 25 " 18/1800 10.7 136.0 1009 25 " 19/0000 10.6 137.0 1009 25 " 19/0600 10.6 138.0 1010 20 " 19/1200 10.6 139.0 1010 20 " 19/1800 absorbed into ITCZ	17 / 1800	11.2	131.9	1009	25	"
1870000 10.9 133.9 1009 23 18/1200 10.8 134.9 1009 25 " 18/1800 10.7 136.0 1009 25 " 19/0000 10.6 137.0 1009 25 " 19/0600 10.6 138.0 1010 20 " 19/1200 10.6 139.0 1010 20 " 19/1800	18 / 0000	11.0	132.9	1009	25	"
18 / 1200 10.8 134.9 1009 25 18 / 1800 10.7 136.0 1009 25 " 19 / 0000 10.6 137.0 1009 25 " 19 / 0600 10.6 138.0 1010 20 " 19 / 1200 10.6 139.0 1010 20 " 19 / 1800	18 / 0600	10.9	133.9	1009	25	"
187 1800 10.7 130.0 1009 23 19 / 0000 10.6 137.0 1009 25 " 19 / 0600 10.6 138.0 1010 20 " 19 / 1200 10.6 139.0 1010 20 " 19 / 1800 absorbed into ITCZ	18 / 1200	10.8	134.9	1009	25	"
19 / 0000 10.6 137.0 1009 25 " 19 / 0600 10.6 138.0 1010 20 " 19 / 1200 10.6 139.0 1010 20 " 19 / 1200 10.6 139.0 1010 20 " 19 / 1800 absorbed into ITCZ	18 / 1800	10.7	136.0	1009	25	"
19 / 0600 10.6 138.0 1010 20 " 19 / 1200 10.6 139.0 1010 20 " 19 / 1800 absorbed into ITCZ	19 / 0000				25	"
19 / 1200 10.6 139.0 1010 20 " 19 / 1800 absorbed into ITCZ	19 / 0600	10.6		1010	20	"
19 / 1800 absorbed into ITCZ						"
						absorbed into ITCZ
		17.7	122.2	984	70	

Forecast	Forecast Period (h)							
Technique	12	24	36	48	72	96	120	
GFNI	29 (19)	61 (17)	98 (15)	128 (13)	152 (9)	224 (5)	808 (1)	
GFDI	28 (21)	40 (19)	63 (17)	88 (15)	132 (11)	197 (7)	180 (3)	
HWFI	31 (21)	48 (19)	73 (17)	116 (15)	224 (11)	318 (7)	318 (3)	
GFSI	37 (21)	56 (19)	79 (17)	110 (15)	193 (10)	293 (6)	349 (1)	
AEMI	28 (21)	39 (19)	56 (17)	69 (15)	140 (11)	217 (7)	233 (3)	
NGPI	37 (21)	58 (19)	88 (17)	133 (15)	210 (11)	262 (7)	357 (3)	
UKMI	40 (19)	69 (17)	105 (15)	152 (13)	259 (9)	365 (5)	266 (1)	
EGRI	40 (19)	68 (17)	104 (15)	151 (13)	257 (9)	363 (5)	288 (1)	
EMXI	22 (16)	32 (15)	45 (13)	60 (11)	77 (8)	50 (4)	163 (1)	
BAMD	37 (21)	70 (19)	107 (17)	144 (15)	239 (11)	384 (7)	503 (3)	
BAMM	41 (21)	78 (19)	120 (17)	161 (15)	252 (11)	335 (7)	379 (3)	
BAMS	44 (20)	85 (18)	130 (16)	185 (14)	276 (11)	295 (7)	333 (3)	
LBAR	36 (19)	75 (17)	122 (15)	165 (13)	253 (10)	355 (6)	399 (3)	
TVCN	28 (21)	40 (19)	64 (17)	96 (15)	135 (11)	163 (7)	84 (3)	
GUNA	27 (19)	46 (17)	74 (15)	114 (13)	201 (8)	287 (4)		
FSSE	28 (20)	43 (18)	73 (15)	104 (14)	167 (10)	228 (5)	205 (1)	
CLP5	43 (21)	83 (19)	141 (17)	189 (15)	310 (11)	407 (7)	365 (3)	
OFCL	29 (21)	46 (19)	74 (17)	106 (15)	169 (11)	215 (7)	182 (3)	
NHC Official (2003-2007 mean)	31.9 (1282)	55.1 (1129)	77.4 (979)	97.9 (849)	136.2 (620)	180.1 (439)	226.1 (293)	

Table 2.Track forecast evaluation (heterogeneous sample) for Hurricane Marie, 1-6October 2008.Forecast errors (n mi) are followed by the number of forecasts in parentheses.Errors smaller than the NHC official forecast are shown in boldface type.

Forecast	Forecast Period (h)							
Technique	12	24	36	48	72	96	120	
OCD5	6.7 (21)	11.8 (19)	15.4 (17)	17.2 (15)	12.0 (11)	5.0 (7)	6.7 (3)	
GHMI	6.3 (21)	11.4 (19)	14.4 (17)	16.7 (15)	13.5 (11)	5.4 (7)	2.3 (3)	
HWFI	6.1 (21)	8.7 (19)	13.3 (17)	17.1 (15)	14.1 (11)	13.6 (7)	18.7 (3)	
LGEM	6.7 (21)	11.5 (19)	14.8 (17)	14.7 (15)	11.7 (11)	5.4 (7)	7.0 (3)	
DSHP	6.3 (21)	10.6 (19)	12.6 (17)	13.1 (15)	13.2 (11)	8.0 (7)	13.7 (3)	
FSSE	5.8 (20)	10.2 (18)	13.7 (15)	15.5 (14)	10.2 (10)	4.2 (5)	4.0 (1)	
ICON	6.0 (21)	9.7 (19)	12.3 (17)	15.3 (15)	12.7 (11)	6.6 (7)	10.3 (3)	
OFCL	5.2 (21)	10.0 (19)	11.8 (17)	12.0 (15)	10.0 (11)	5.7 (7)	6.7 (3)	
NHC Official (2003-2007 mean)	6.2 (1282)	10.4 (1129)	13.9 (979)	16.3 (848)	18.7 (620)	19.2 (439)	19.1 (293)	

Table 3.Intensity forecast evaluation (heterogeneous sample) for Hurricane Marie, 1-6October 2008.Forecast errors (kt) are followed by the number of forecasts in parentheses.Errors smaller than the NHC official forecast are shown in boldface type.

	-140°	-135°	-130°	-125°	-120°	-115°	-110°
25°	Hurricane Marie 1-6 October 2008		· · · · · ·	· · · · ·	· · · · · ·	· · · · ·	25°
23	Major Hurricane Hurricane Tropical Storm Subtropical Storm Subtropical Storm Wave/Low +++ Extratropical © 0000 UTC Pos/Date		· · · · · · ·	· · · · · · · · · · · · · · · · · · ·	· · · · ·	
20°	1200 UTC Postbare 1200 UTC Position <i>PPP</i> Minimum Pressure			7 . 6	° ⁵ · 984 mb · · ·		20°
	· · · · · · · ·	· · ·	· · · · · · ·				
15°				· · · · · · · · · · · · · · · · · · ·			
	· · · · · · · ·	· · · ·	· · · · · · · ·	0 12 0 12 15 14 13 0	· · · · · ·	· · · · ·	
10°	· · · · · · · · · · · · · · · · · · ·			16 			10°
	· · · · · · · ·				· · · · · ·		
5°				· · · · ·			5°
		0 17	5 350	700	1,050 Nautical Mi	iles	
	-140°	-135°	-130°	-125°	-120°	-115°	-110°

Figure 1. Best track positions for Hurricane Marie, 1-6 October 2008. Track positions during the remnant low stage are based on analyses from the NOAA Tropical Prediction Center's Tropical Analysis and Forecast Branch (TAFB).

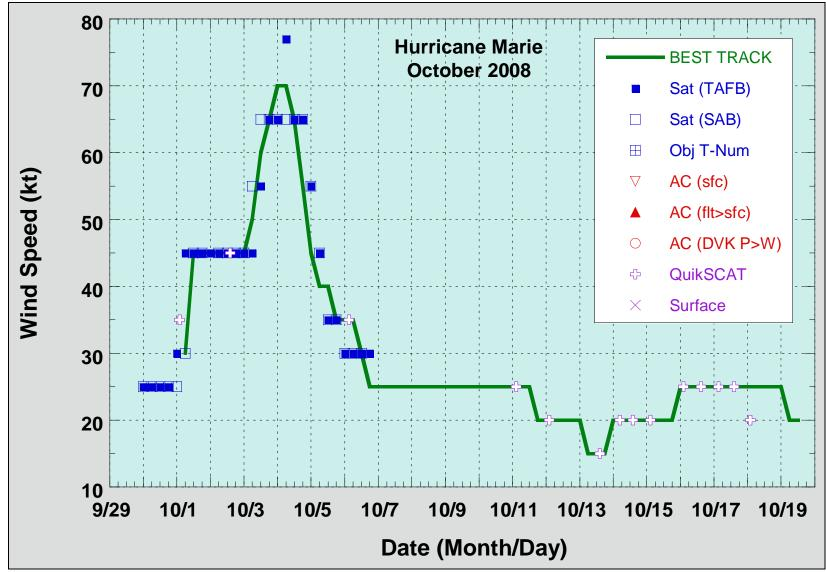


Figure 2. Selected wind observations and best track maximum sustained surface wind speed curve for Hurricane Marie, 1-6 October 2008. Dashed vertical lines correspond to 0000 UTC.

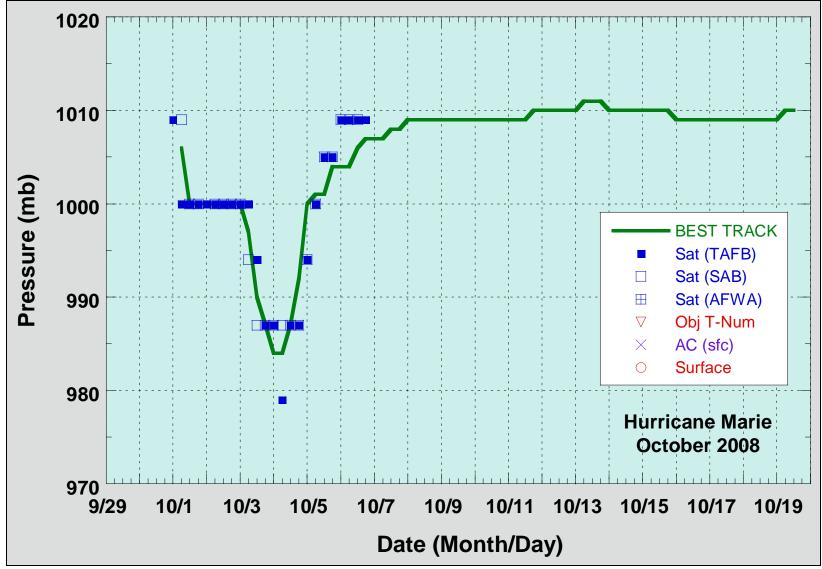


Figure 3. Selected pressure observations and best track minimum central pressure curve for Hurricane Marie, 1-6 October 2008. Dashed vertical lines correspond to 0000 UTC.




Figure 4. A 1447 UTC 3 October 2008 SSM/I 85 GHZ Color image depicting the closed eyewall of Hurricane Marie located near 17.6° N 122.0° W (image courtesy of the U.S. Navy Fleet Numerical Meteorology and Oceanography Center, Monterey, CA).